

## JOIN THE HEART OF CHAPEL STREET

MELBOURNE'S ICONIC RETAIL, ENTERTAINMENT & LIFESTYLE PRECINCT CNR
COMMERCIAL ROAD

OPEN 7 DAYS
PRANCENTRAL.COM.AU



# CENTRAL TO FASHION, FOOD, FITNESS & HEALTH

Locate yourself in the heart of Chapel Street, corner of Commercial Road, adjacent to Coles and Woolworths and a 500-bay car park.

- 3 Levels of Retail
- 36 stores
- 200 Seat Food Court





## JOIN THESE RETAILERS

























































# **QUICK FACTS**

- 1. PRIME CHAPEL STREET LOCATION
- 2. 3 LEVELS OF RETAIL, OVER 5,405 M<sup>2</sup> GLA
- 3. ANNUAL ESTIMATED TRAFFIC FIGURES OF 1.5 MILLION
- 4. BAY CAR PARK

- 5. HEALTH, SERVICES, FASHION & BEAUTY OFFER
- 6. 200 SEAT FOOD COURT WITH COMPLIMENTARY WIFI & CHARGE BAR STATION



- 7. ADJACENT TO COLES, WOOLWORTHS & PRAHRAN SQUARE
- 8. EASY TRAM & TRAIN ACCESS



### **OUR TENANCY MIX & DEMOGRAPHIC**


Pran Central serves a diverse mix of people including young professionals, singles and couples. There are several high-density apartment dwellings within a 1km radius with direct access to the centre. Pran Central is well serviced by public transport with tram and train services in proximity.

Pran Central Shopping Centre is a hub for everyday Services, Health, Beauty, Fashion, Lunch and Coffee needs.

The Centre's trade area encompasses Prahran, Toorak, South Yarra, Armadale, Windsor, St Kilda, Albert Park, Caulfield, Cremorne, Richmond and Malvern. The Chapel Street Precinct is home to major retail brands, including Rebel Sport; JB Hifi; Dan Murphys and Nike.

The iconic Prahran Market is located on Commercial Road just a few doors up from Pran Central and offers a great variety of fresh food and produce.

Parking for 500 cars is located under Prahran Square directly adjacent to the Centre's Cato/ Wattle Street Mall entry.





# **DEMOGRAPHICS** CITY OF STONNINGTON\*

The City of Stonnington population for 2021 is 104,703 and is forecast to grow to 143,257 by 2036

19,476 people living within 2km radius of Pran Central, in Prahran & Windsor

Annual average population growth +1.3%

\*Population and household forecasts. 2021 to 2036, prepared by i.d. the population experts, for the City of Stonnington, June 2023, derived from the 2021 ABS statistics

#### **Customer Profile**

82.7%

medium/high density housing

49.9%

Couples without children 72.5%

white collar workers

44.9%

households rented

63.9%

Australian born

31%

31% aged 25-39

(12% aged 25-29)

derived from the 2021 ABS statistics.

Median household income is \$2,210 per week against the Victorian average of \$1,759.

Toorak Rd SOUTH **YARRA** 3141 Malvern Rd **PRAHRAN** High St 3181 **ARMADALE** 3143 WINDSOR 3181 Princess Hwy ST KILDA **EAST** 3183 ST KILDA 3182 **CAULFIELD** 3162 **BALACLAVA** 3183 **ELWOOD** 3184

### CHAPEL STREET MAJOR RETAILERS





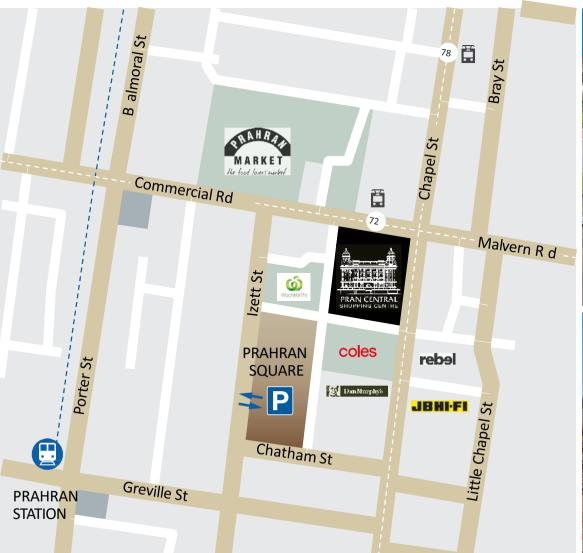










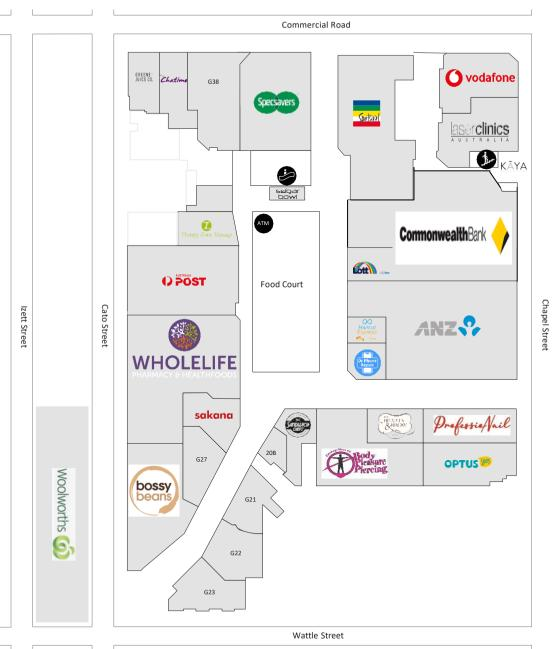


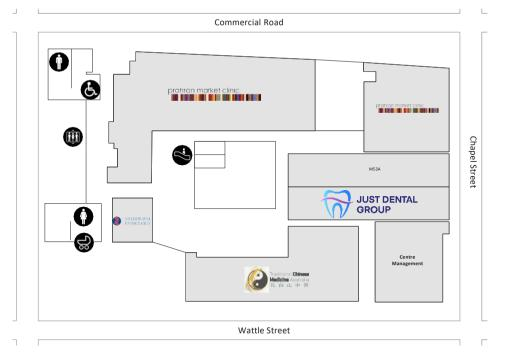




**Ground Level** 

#### Mezzanine Level





#### **Basement Level**









